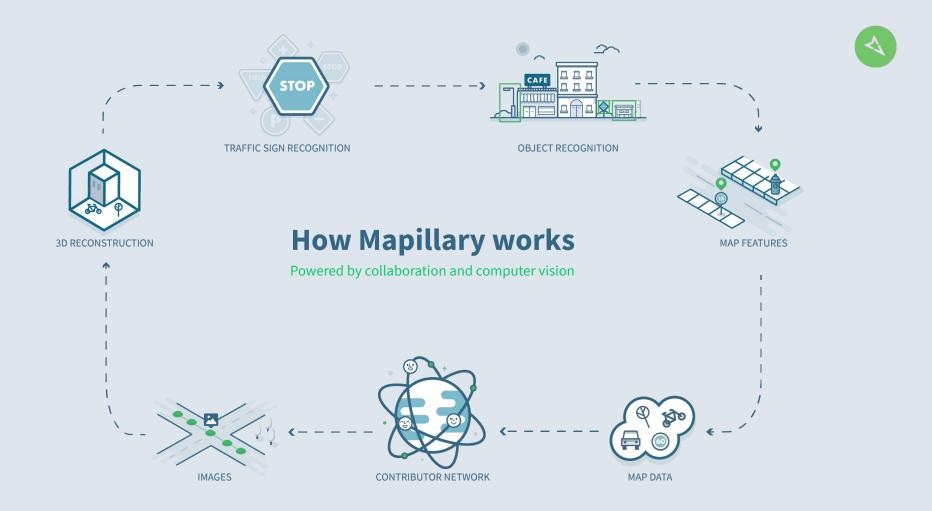
# Integrating Images and Data with GIS Systems





# Mapillary is the street-level imagery platform that scales and automates mapping.

# We provide imagery and map data for community, government, and commercial maps



#### Scale up collection and data extraction



Collect imagery with any device



Upload to Mapillary



**Processed within 24 hours** 





#### Our customer deeply integrate maps and mobility





powering 4 out of 5 in-car navigation systems in North America and Europe ~3.8 million contributors, a free, openly licensed, map of the world



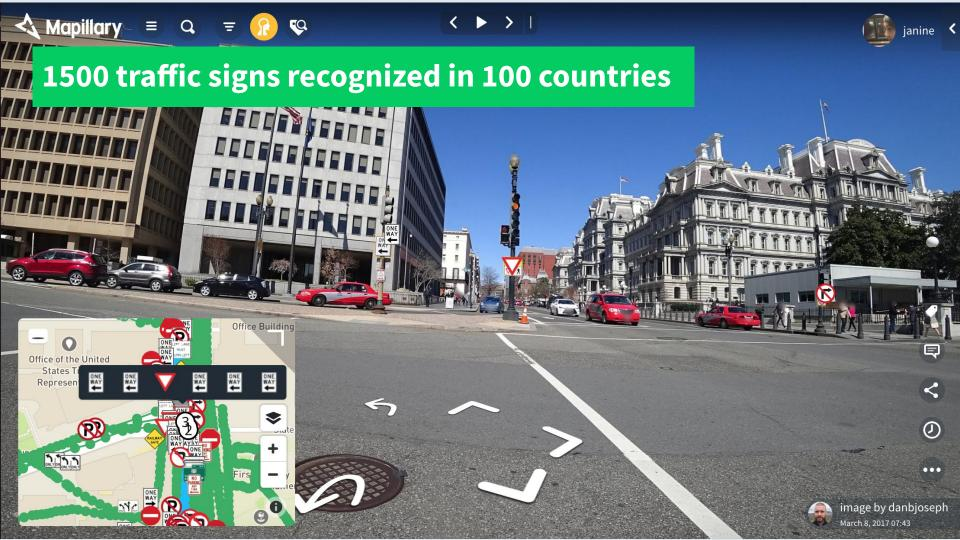


the world's most powerful mapping and spatial analytics software

#### 250 million miles driven per day

# 99.9% of faces and license plates blurred

MAN

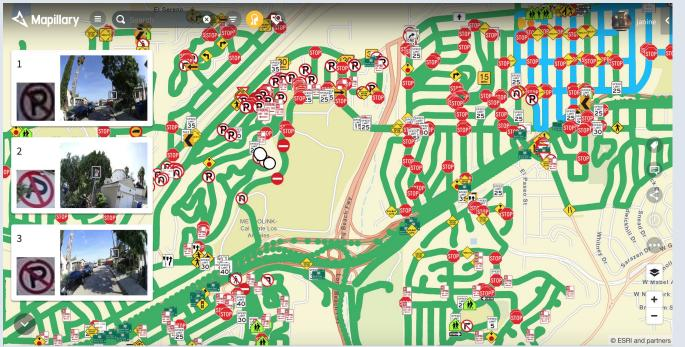






# SHOWCASE


#### **Feature Extraction**



Los Angeles **County** DPW collects imagery from inspector vehicles every month to track changes in traffic signs.



### **Trail Mapping**



**Westchester County** 

created "trail views" of hiking paths in parks all over the county to complement highly accurate trail maps from aerial surveys.

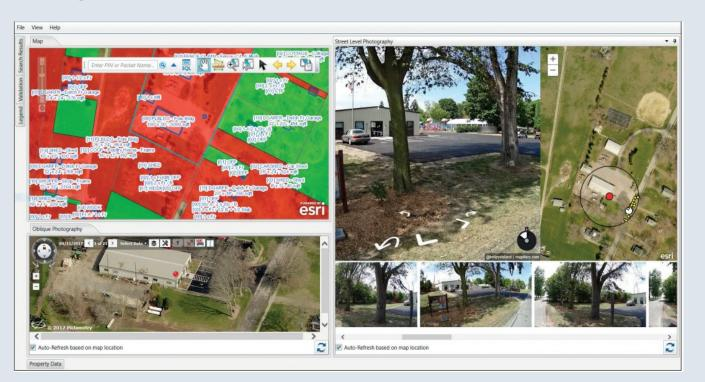


#### **Stream Mapping**



#### **Pottawattamie County** mapped out their streams all over the county on kayaks using 360 cameras to look into erosion, vegetation encroachment, trees etc.


#### **Integrate Layers**



**Erie County, Ohio** Match images to parcels for land registration and appraisals



#### **Greater Reach**



Santa Clara VTA collects imagery for land use development reviews to support transit service extensions and to manage congestion



#### **Frequent Updates**



**City of Detroit** tracks progress on capital projects, real estate, map features using street-level imagery viewed over time.



## **Quick Turnaround**

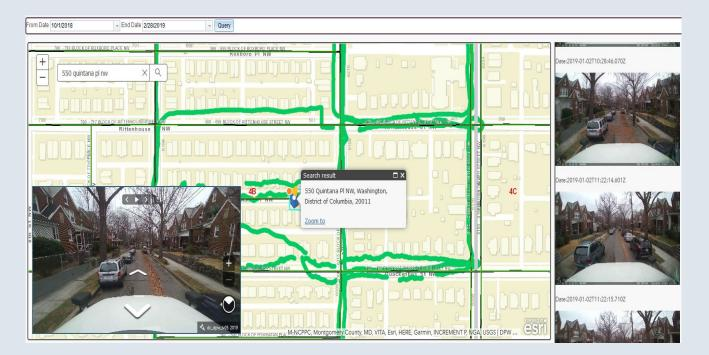


The **Connecticut Department of Transportation** collected imagery for Autonomous Vehicle testing corridors within a week to meet project deadlines.



#### **Resource Efficient**





Washington D.C. **Department of Public Works** conducted a pilot with sanitation trucks equipped with dashcams to collect before/after imagery for leaf season operations

#### Map the world with us!

# **THANK YOU!**



muthu@mapillary.com