



Local Government Data Sharing

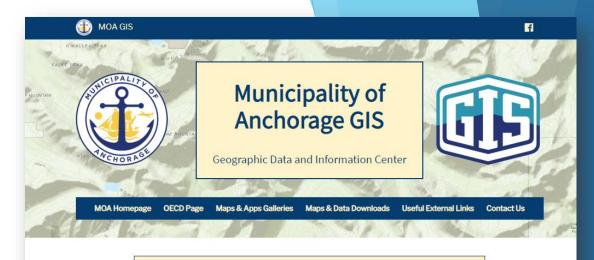
Municipality of Anchorage

Geographic Data & Information Center (GDIC)

Tina Miller, P.E., Geographic Information Officer
Amber Jackson, Lead GIS Analyst
Mike Knapp, Lead GIS Analyst

MOA Public GIS Data Access

- Via our esri Hub page
 - https://moa-muniorg.hub.arcgis.com/
- Interactive maps
- Over 15,000 PDF maps available for download
- Over 70 datasets available for download
- Over 200 public feature services in AGOL



The Geographic Data and Information Center supports all municipal departments by providing geographic data, data management, products and services.

x ancgis@muni.org

Featured Maps and Apps

These are the most popular maps and apps from our galleries below!











Data Sharing

- ► We share our data
 - ▶ The public has access to the same data that MOA staff has

- ▶ We use other people's data
 - ► Alaska Department of Fish & Game
 - ► Alaska Department of Natural Resources
 - Kenai Peninsula Borough
 - ► Mat-Su Borough

Verify authoritativeness!




MOA Areas Closed to Trapping

▶ New ordinance (5/2019) to expand existing "No Trap" areas


Requires MOA to build the new area in GIS

- Requires data from
 - Alaska Department of Fish & Game
 - ▶ No trapping area
 - Alaska Department of Natural Resources
 - Chugach State Park Boundary



Assisted Living Facilities

- MOA automates download of State of Alaska DHSS listing (xlsx) of Assisted Living Homes (weekly)
- Addresses are geocoded and used to create mapbooks.



911 System Data

Kenai Peninsula Borough

MOA accesses GDB link for addresses/streets

Mat-Su Borough

- MOA Accesses AGOL feature service for addresses/streets
- MOA auto-notifies Mat-Su Borough if we find a duplicate street ID
- MOA transforms this data to meet our 911 system requirements.
- ▶ It is then distributed to AFD & APD

Thank you!

Questions?



https://moa-muniorg.hub.arcgis.com/